## GEO WEEK & MINISTERIAL SUMMIT 2023

EO data and technologies support sustainable practices and mining policies How can EO support implementing the Critical Raw Materials Act

Gerardo Herrera, DG GROW, European Commission

#TheEarthTalks



science & innovation

Department: Science and Innovation REPUBLIC OF SOUTH AFRICA





## GEO WEEK & MINISTERIAL SUMMIT 2023

EO data and technologies support sustainable practices and mining policies

**#TheEarthTalks** 



science & innovation

Department: Science and Innovation REPUBLIC OF SOUTH AFRICA





## EO data and technologies support sustainable practices and mining policies

New free satellite hyperspectral data and related mining applications and use-cases



#### 7. 11. 2023, 14.00 – 14.30

Veronika Kopackova-Strnadova







## OUTLINE

Earth Observation platforms, sensors and mining value chain

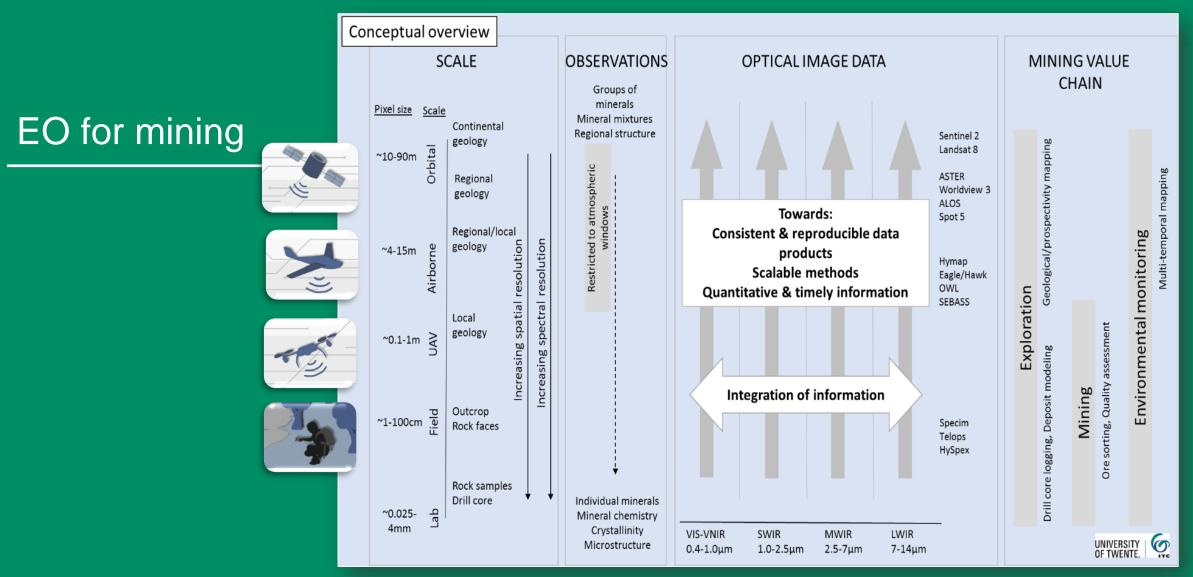
Multi vs. hyperspectral remote sensing

**PRISMA** satellite HS data

**EMIT HS data/ISS** 









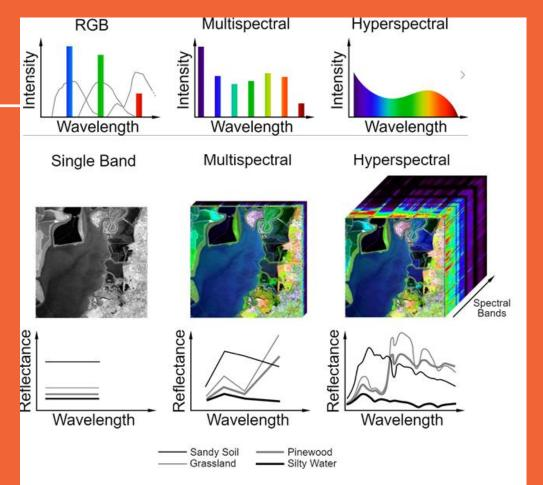
## Multi vs. hyperspectral RS

• Hyperspectral sensors measure reflected light like many other satellites, but since it is recording hundreds wavelengths, it can detect the fingerprints of the materials on

Earth's surface.

https://earthobservatory.nasa.gov/Features/ EO1Tenth/page3.php








### **PRISMA** satellite hyperspectral data

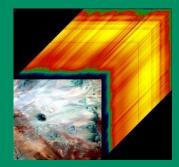
**PRISMA**, started its journey in space on **March 22<sup>nd</sup>, 2019**, aboard a VEGA carrier, completes the current offer by the **Italian Space Agency** an innovative **hyperspectral optical sensor**, able to provide a unique informative contribution for **different applications**.



- Chemical-physical composition of the surface of the Earth. In fact, each material has its own spectral signature, an actual fingerprint: a unique combination of colors, named as spectral bands.
- PRISMA is able to analyze this fingerprint from its orbit at an altitude of 615 km

- National EO hyperspectral Mission fully funded by ASI and realized by Italian Industries Consortium led by OHB Italia, Leonardo and Telespazio
- Pre-operational and technology demonstrator for
  - Space qualification of PAN/HYP payload
  - Development of PAN/HYP products up to Level 2D (BOA geocoded reflectance)
- Access to Users since May 2020 <u>https://prisma.asi.it/</u>
- Sensor operates in Pushbroom scanning mode recording the radiation reflected from the Earth surface (spectral cubes) in 400nm – 2505nm spectral window
  - 240 total bands in VNIR (#66, 400–1010 nm) & SWIR (#174, 920–2505 nm), partial spectral overlap
  - High spectral Resolution (better of 14 nm)
  - Medium spatial resolution (30m) and swath (30km)
  - PAN camera offers added capability with 5m resolution





### PRISMA data access

(Isi)	Car -				()		RISMA	
• Layers	<b>BRO I</b>		-					0-
Produit search	and the second s			1 in				8
() Area of interest. Seculor ADIa =	in a second	11.		-				BAIM
New South Walks area	E. MAN	~ 1,	1	-11				-
Place Search			and the	11				
· Piscenaria	a later		1.180 BE					
· Selection tota	Contraction of the second		ALC: NOT					
tele Extra Data	20 Products Time Excitors							
Guicklook	Product StartTime	Product StopTime	File 7(0+	Sensor Mode	Inventory date	Clevel conversion	Arshived	
Open	2020-03-19 00 39-30 7192	2000-85-19-00 38-43-0292	PRS_LD_EO	NA	2020-03-19 10 48 47 0162	9.52567	104	*
3 13 A. A. A.	2020-03-19-00-39-43-0292	2020-03-19-00 39-47-3392	PRS_LD_ED	NA	2020-03-10 10 48 45 1422	25.5424	518	1.00
	2020-03-19 00 39 47 3392	2020-23.10.00.30.51.6492	PR5_L0_E0	NA	2020-03-15 10 48 49 7972	72 7001	194	-
100 M	2020-03-19-00-39-51-645Z	2000-03.18 00 39 55 9562	PR8_10_50	NA	2020-03-19 10 48-51-5152	342.0036	the	
A Mark Street and	2020-03-10-00-37-43-0062	2020/05/19 00:37 46 1962	1985_10_00	NA.	2020-03-19-08-53-21.1262	21.7211	the contract	
	When my wall an initial sector	2020 23 10 20 20 20 23 2022	805.15.55	1.11.24	NEW IN YEAR CLARKER	11.0004	and a	
				No. of Concession, Name				_
				2025-55	50 67709 452 Lat: 37'68'22'5	Lon: 140'24'48'	e Q	<b>20</b> III

https://www.asi.it/en/earth-science/prisma/

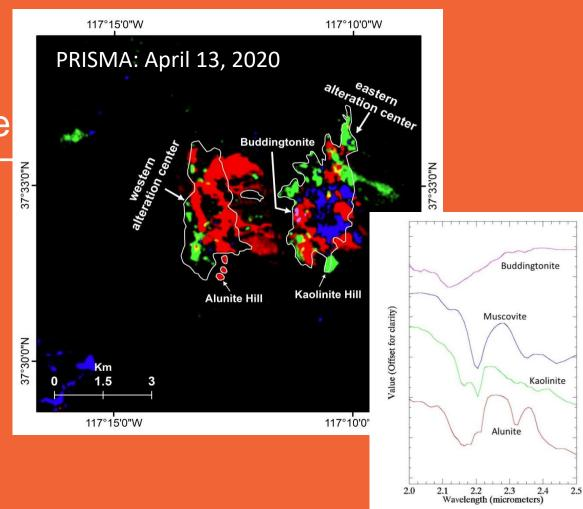


#### The PRISMA catalogue on the GEOSS portal can be accessed from here



### **PRISMA:** mineral alteration example

- The Cuprite study area in Nevada, USA
- Color composite of the results for alunite (red), kaolinite (green), hydrated silica (blue). The mapping results for the mineral buddingtonite (shown by violet color pixels at the eastern alteration center) are plotted onto the color composite as well.
- PRISMA hyperspectral data can accurately detect alteration minerals such as alunite, kaolinite, illite/muscovite. In addition, the hydrated silica zone at Cuprite was correctly mapped using the PRISMA satellite hyperspectral data.




https://www.semanticscholar.org/paper/Application-of-PRISMA-satellitehyperspectral-to-at-Bedini-Chen/b5f3748a1e67fcd1475ca921bcef5b274909040f



#### **Potential Applications Areas**

Natural Hazards





EMIT acquisition over flooded regions in Pakistan during 2022

#### **Environmental pollution**

From oil spills, to ocean plastics, to acid mine drainage, environmental pollution and damage can impact societies and ecosystems across the globe. Spectrometers like EMIT have been used to map oil extent from the deep water horizon spill in the Gulf of Mexico, plastics in the environment, and to accelerate clean up of an acid mine superfund site in Leadville, CO. As EMIT acquires data across the globe, there is great potential to use them to assist with environmental clean up in response to disasters such as oil spills and remediation efforts to clean up historic mine sites.

sediment load.

Assessing the risk of hazards, both before they

guide disaster management strategies. For

those from EMIT to locate the distribution of

particular minerals on the slopes of volcanoes

which can indicate increased likelihood of debris

flows, allowing communities to plan around these

high risk areas. Another example is flood response,

flood extent, ecosystem impacts, and surface water

where EMIT data could provide information on

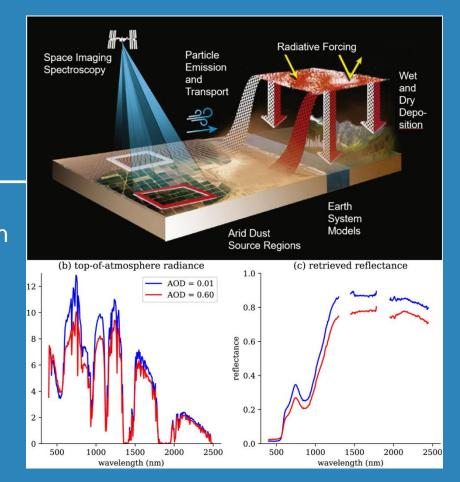
occur and in response to events, allows for more

effective planning and implementation of disaster

example, it is possible to use reflectance data like

response efforts. EMIT data could enable detection of a variety of natural hazards and could be used to

 non-photosynthesizing vegetation, and ten important minerals over arid regions of the planet.



NASA's Open Source Science Initiative provides research grade data products to the public, in addition to its science deliverables.




### EMIT data access

#### DATA > EMIT OPEN DATA PORTAL

## VISIONS: The EMIT Open Data Portal VISIONS: The EMIT Open Data Portal

Coverage and Forecasts | Mission Products | Greenhouse Gases | Other Applications

Coverage and Forecasts | Mission Products | Greenhouse Gases | Other Applications





Coming Soon! As part of EMIT's mission, the science team will be delivering EMIT 10 minerals and fractional cover, along with uncertainties, to the LP DAAC. As our scientists complete reviews of each product, these data will become available (in 2023). We will also provide visual representations of them here for accessibility. Links to download the actual data sets from the LP DAAC will be provided.

#### https://earth.jpl.nasa.gov/emit//

<u>https://earth.jpl.nasa.gov/emit/news-</u> <u>events/news/?page=0&per\_page=40&order=publish\_date+desc%2C</u> created\_at+desc&search=



## **EMIT** hyperspectral

One of NASA's airborne missions ha to test EMIT's spectroscopic approad mineral composition. In the Salton S California, the Airborne Visible/Infrare Spectrometer (AVIRIS) instrument co large data set in the figure below. By spectrum for every point in the image successfully mapped the minerals he goethite, calcite, and kaolinite based distinct spectral signatures. These at minerals for the EMIT investigation (I NASA/JPL)

https://www.eoportal.org/satellite-mis emit#science-objectives





Figure 17: Mineral map of part of South-West Libya, measured by NASA's EMIT instrument. (Image credit: NASA/JPL-Caltech)

#### & Ministerial Summit 2023



## GEO WEEK & MINISTERIAL SUMMIT 2023

EO data and technologies support sustainable practices and mining policies

**#TheEarthTalks** 



science & innovation

Department: Science and Innovation REPUBLIC OF SOUTH AFRICA







# Remote Sensing in support of ASGM policy development, implementation and evaluation

06.11.2023



Dr. Abdul-Wadood Moomen









Background

**Methods** 

Key findings

Recommendations



#### **ARTISANAL AND SMALL-SCALE GOLD MINING**

## Background



20% of world's gold



Involves 4 to 5 million women and children






Releases 35% of all mercury pollution to the environment







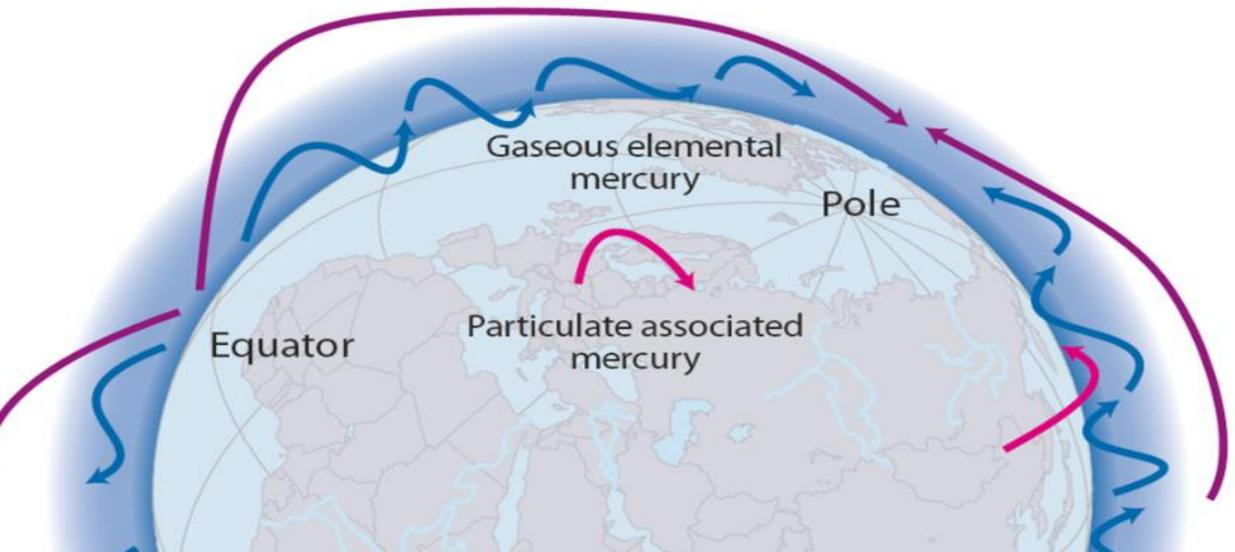








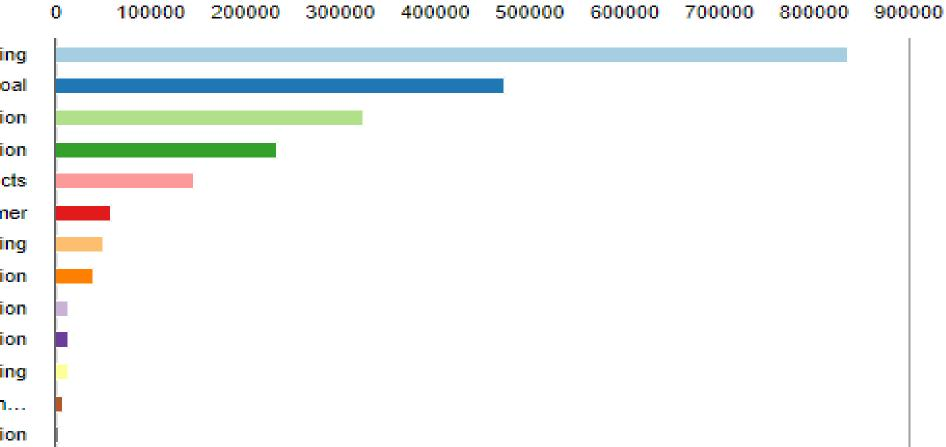






### Mercury Emissions Estimates by Sector [kg], 2018 Global (2,223,594 kg)

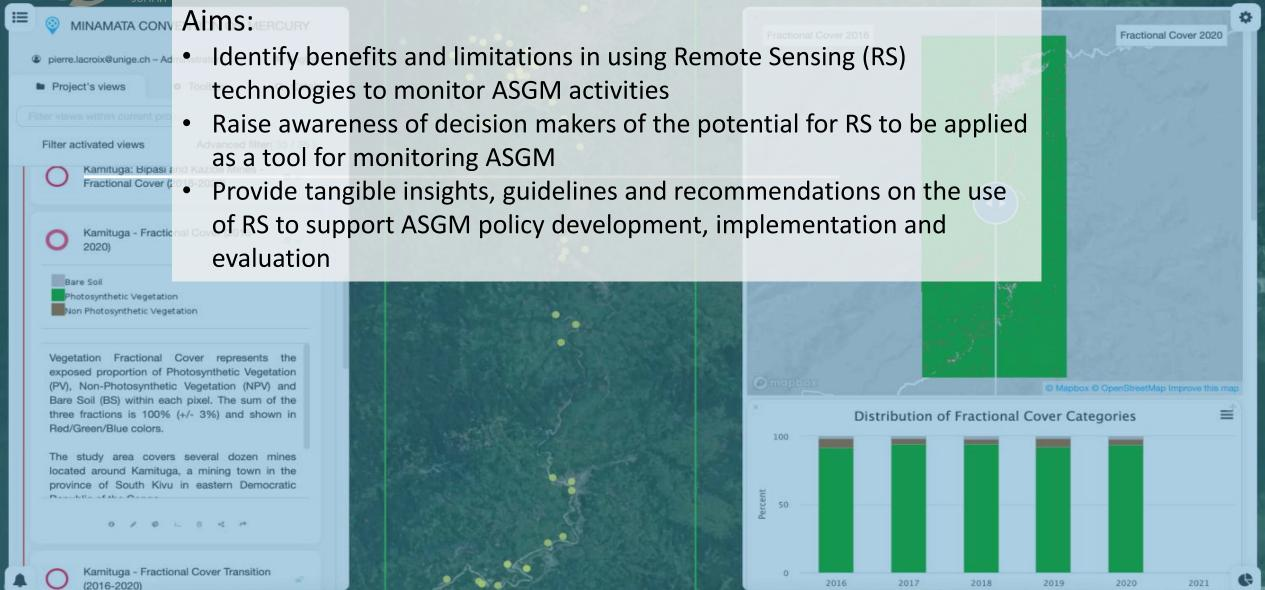
Artisanal and small scale mining Stationary combustion of coal Non ferrous metals production Cement production Waste from products Vinyl chlorine monomer Biomass burning Ferrous metals production Chlor alkali production Waste incineration Oil refining Stationary combustion of oil an... Cremation













## **Key findings (benefits)**

- 1. Identification of key benefits of using RS for ASGM monitoring
  - In terms of analysing large areas
  - Analysing back in time
  - Analysing inaccessible/remote areas
  - Scalability
  - Combining multispectral information (optical and radar)
  - Integrating RS results with other geographical or in-situ data in GIS software to understand correlations between different factors
  - In terms of the increasing availability of processing platforms, pre-processed data and available tools
  - Land use/land cover methods applied to ASGM will likely increase their accuracy and ease of use through time
  - Same for RS data spatial and temporal resolution



## 2. Limitations of using RS (non technical)

- Technical competences are present in scientific communities but not always in policy agencies and governmental agencies
- Technical competences are not always present in local mining associations and local communities, decreasing their involvement in the monitoring process and the policy development. This can sometimes undermine local trust and inflame tensions
- RS technology used for environmental surveillance purposes can lead to "crime mapping" and enhance socio environmental disputes



- 3. Identification of 15 key technical limitations of using RS (annex)
- 4. Development of a set of guidelines for ASGM practitioners who want to start with the use of RS (annex)
- 5. Implementation of 4 case studies using RS tools to monitor ASGM impacts on the environment (annex)
  - In Eastern DR Congo, Peru, Colombia
  - For monitoring land cover change and water turbidity
  - Using Open Data Cube and Google Earth Engine
  - Dissemination on MapX
- 6. Recommendations for different typologies of users
  - Researchers
  - International organizations and funders
  - Data and software providers
  - Governments officials and policymakers in ASGM countries



## **Recommendations for governments/policymakers**

- Include GIS and RS tools in programmes related to ASGM policy development
- Integrate with local knowledge
- Solicit the know-how from local universities
- Build capacity among local universities lacking technical knowledge
- Encourage multi-disciplinarity, e.g. combine RS outputs with other information (social, health, conflicts, demography)
- Involve local communities and mining associations in the elaboration of ASGM policies and programmes
- Disseminate RS outputs on cartographic media to make them understandable by a non technical audience
- Pay attention to crime mapping



## Thank you for your attention

#TheEarthTalks GEO WEEK & Ministerial Summit 2023



Photos: the negative impacts of informal ASGM on river networks in Ghana.Left: pollution of the Pra River.Right: pollution of the Ankobra River



## Partners and Affiliations















## GEO WEEK & MINISTERIAL SUMMIT 2023

EO data and technologies support sustainable practices and mining policies

**#TheEarthTalks** 



science & innovation


Department: Science and Innovation REPUBLIC OF SOUTH AFRICA







#### #TheEarthTalks



## **MINEYE**

Earth Observation techniques for MINe lifE cYcIE monitoring using ML-based data fusion approach

Project duration: 2024-2028 irene Benito, Planet







+

## **MINEYE Consortium**





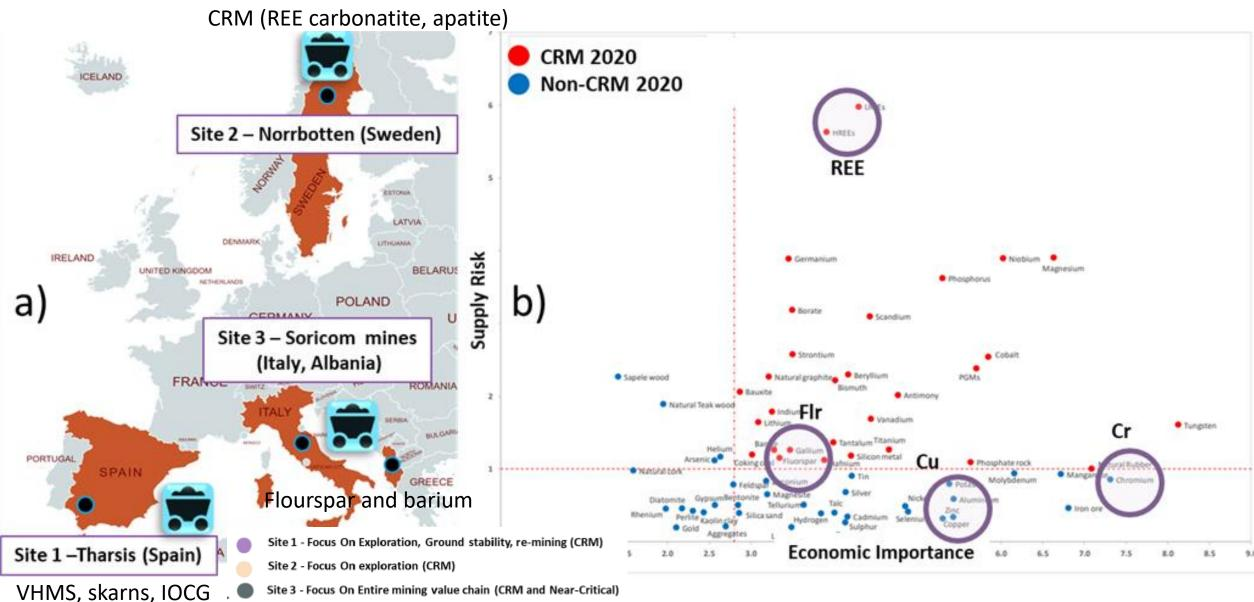


#TheEarthTalks

## MINEYE OBJECTIVES

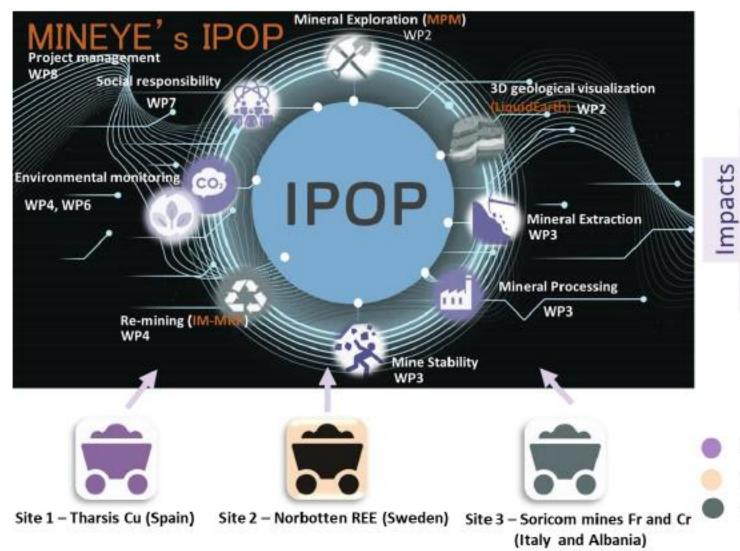
- To develop a web-interface for better integration of existing and newly collected EO and survey data to optimize operations within the entire mining life cycle
- To turn mining wastes to extractable materials meanwhile reducing mine tailings environmental footprints at local and global scales, and secure mine safety during mineral extraction
- Demonstrate the technologies in different case studies covering the whole value chain to validate the applicability and replicability of the MINEYE technologies in various mining contexts of relevance (exploration of yet-to-be exploited areas, secondary mining, revalorization of historical mines)
- To ensure knowledge sharing and uptake to maximize impacts

## Demo sites and significance of their deposits



Three demonstrations sites for the MINEYE project, all with focus on CRMs two of which covering full mining life cycle of exploration, mineral extraction, ground stability, mine tailing and re-mining potential studies. b) Criticality assessment results (individual materials and groups) for Chromium (EC report 2020)

### **MINEYE's Interfacing, Programming and Optimization Platform (IPOP)**





Sustainable and green mining

- High-suscess rate for explorations
- Safer mining operations
- Digital mining operations
- Less generated waste from mineral processing
- Maximized utilization of existing data
- Socialy responsible mining
- Environmental friendly mining

- Site 1 Focus On Exploration, Ground stability, re-mining (CRM)
- Site 2 Focus On exploration (CRM)
- Site 3 Focus On Entire mining value chain (CRM and Near-Critical)



#TheEarthTalks


**GEO WEEK & Ministerial Summit 2023** 

## What will Planet do?

- Data fusion PlanetScope and Tanager and testing for:
- Monitoring the environmental impact of mining residues
- Mineral mapping (secondary raw minerals, mineral prospectivity maps)



## **Outcomes**



The outcomes of the MINEYE project are very much aligned with the pillars of the recent Critical Raw Material act, as the project proposes a tool for more efficient and sustainable mining practices.

As outlined in the Strategic Implementation Plan of the EIP on Raw Materials, the establishment of a network of research, education and training centres as well as the sharing of best practices within the EU will have a positive impact on the development of disruptive solutions to the challenges of the European mining industry.


The MINEYE project will participate in creating methodologies, best practices and standards to help policy makers harmonize mining practices and sustainability expectations across Europe.

Resulting optimization of mining activities will thus reduce import dependency and increase autonomy in key strategic value chains that depend on a secured supply of critical material. The MINEYE project will demonstrate it for several CRMs and SRMs but could be applied to all CRMs.

## Thank you!

You can contact me at: irene@planet.com

#### #TheEarthTalks



6-10 NOVEMBER

CAPE TOWN, SOUTH AFRICA

## Thank you!



